

Potential Drought Impacts in the Pacific Northwest

A synopsis of presentations and work group sessions from the **Region 6 Drought Resilience Workshop** April 2017 Portland, OR



Forest Service Washing

Washington Office

December 2017

Office of Sustainability and Climate

Northwest Climate Hub

Office of Sustainability & Climate

Potential Drought Impacts in the Pacific Northwest

Background

Over the next several decades, the Pacific Northwest (Oregon and Washington) could be facing drier and hotter summers when demand for water is greatest for people, vegetation, and wildlife. Less precipitation in the summer may be exacerbated by diminishing snowpack because of warmer winters. For example, in 2015 the Pacific Northwest had an exceptionally warm winter and spring that resulted in record low snowpack. This "snowpack drought," combined with high temperatures and low precipitation levels in the spring and summer, led to extremely low flows in streams and rivers, injury to crops, and degraded habitat. The drought resulted in widespread fish mortality and agricultural impacts estimated at \$336 million in the state of Washington (Anderson et al. 2016).

As drought becomes more prevalent in the future, the conditions of natural resources may change rapidly.

The National Drought Resilience Partnership builds on the 2016 Drought Science Synthesis (Vose et al. 2016), promoting drought resilience nationwide. As a part of this effort, the Forest Service conducted a series of workshops across the country to build organizational capacity to address the effects of short and long term drought on forest and rangeland resources, thus informing land management, restoration, and climate change adaptation.

In April 2017, a drought resilience workshop was conducted in Portland, Oregon as a contribution to the National Drought Resilience Partnership. The workshop included nearly 60 participants from the US Forest Service, USDA Climate Hub, USDA Natural Resources Conservation Service, US Environmental Protection Agency, Bureau of Land Management, Bureau of Indian Affairs, Washington Department of Ecology, Washington Department of Natural Resources, Northwest Climate Science Center, Oregon Water Resources Department, Tribal Federal Caucus, and University of Washington.

Topics covered in the workshop included drought and



Types of drought include:

- » Meteorological degree of dryness in weather over a defined period of time;
- » Agricultural links meteorological drought with agricultural impacts;
- Hydrological precipitation deficits, with emphasis on effects on the hydrological system (e.g., water storage and flux); and
- » Socio-economic demand for economic goods exceeds supply as a result of weather/climate-related shortfall in water supply (Wilhite and Glantz 1985).

In terms of forested and rangeland ecosystems, ecological drought is an episodic deficiency in water availability that drives ecosystems beyond thresholds of vulnerability, affects ecosystem services, and triggers feedbacks in natural and human systems (Crausbay et al. 2017).

There is increasing discussion of snow drought, defined as a lack of winter precipitation or a lack of snow accumulation during near-normal winter precipitation (Harpold et al. 2017).

Humans also contribute to or alleviate drought by modifying hydrological processes (e.g., through land use, irrigation, and dam building) (Van Loon et al. 2016).



climate trends; the primary effects of drought on forests, rangelands, and human communities; and the secondary effects of drought, such as wildfire and insect outbreaks. Key messages from presentations and small workgroups are described below.

Future Drought in the Pacific Northwest Region

Average temperatures in the Pacific Northwest are expected to increase 4 to 6 degrees Fahrenheit by the 2050s (relative to the late 20th century), and warming is expected across all seasons (Snover et al. 2013). Overall, warming will increase evaporation of available soil and surface water. However, on the east side of the Cascade Range where conditions are already dry, many droughtadapted species are near their tolerance limit for soil moisture, and further reductions in soil water will have more prominent effects than on the west side of the Cascades. Annual precipitation in Washington and Oregon is projected to increase slightly, but summers are expected to be drier. The average spring snowpack in the Columbia River Basin is projected to decline by 52 percent by the 2080s

(Hamlet et al. 2013), which may affect the timing and quantity of water available in basins that rely on snowmelt.

In general, changes in seasonal and annual precipitation will be small compared to historical year-to-year variability.



Figure 1 - Visit the U.S. Forest Service Drought Gallery for maps, apps, and other resources.

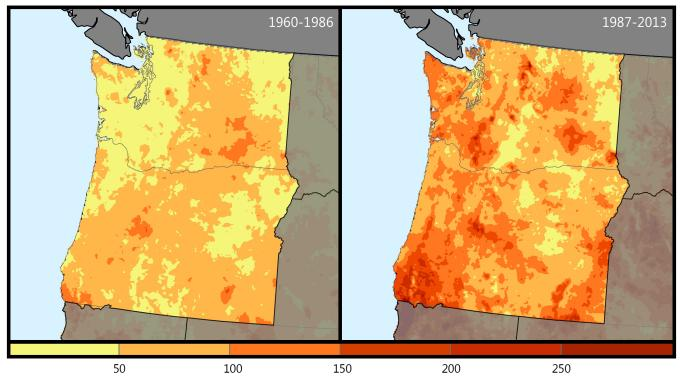


Figure 2 - Cumulative drought severity index, calculated using weighted monthly frequencies of Palmer Drought Severity Index values, reported for the periods 1960–1986 and 1987–2013. This indicates the duration and intensity of the long term drought effects based on historical precipitation and temperature, and shows that droughts in the region became more frequent and severe between these time periods. <u>Click here for more information and interactive maps</u>.



Drought Effects on Water Availability

Surface geology and soils determine drainage properties and the severity of drought effects across mountainous landscapes in the Pacific Northwest. For example, in areas with highly permeable volcanic rock and ash soils, water rapidly infiltrates down hundreds of meters, supporting neither water storage for human uses nor water availability for vegetation during drought (Konrad 2006).

Melting snow during the growing season has historically provided water for vegetation (Elsner 2010). However, reduced snowpack in warm winters decreases late season snowmelt, resulting in earlier peak flows and lower, warmer base flows (Mote et al. 2005, Stewart et al. 2005, Kormos et al. 2016). Some areas are likely to experience a decline in summer streamflow as water drains into deep groundwater storage in basalt aquifers (Drost et al. 1990).

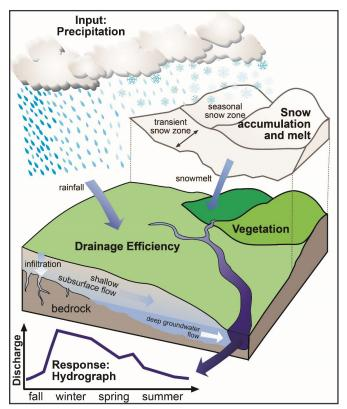


Figure 3 - Precipitation inputs and drainage discharge process (Tague and Grant, 2009).

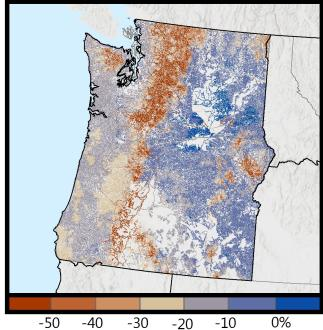


Figure 4 - Projected change in mean summer stream flow from historical mean (1977–2006) and future (2080s) time periods. Values represent changes from current flows. Largest reductions are shown in the mountainous areas, likely influenced by reduced snowpack at higher elevations. The least amount of reduction in mean summer stream flow is expected on the east side of the Cascade Range, although a small reduction in an already dry landscape is likely to have significant effects.



Figure 5 - The Blue Mountains, OR and WA ($^{\odot}$ Miles Hemstrom)



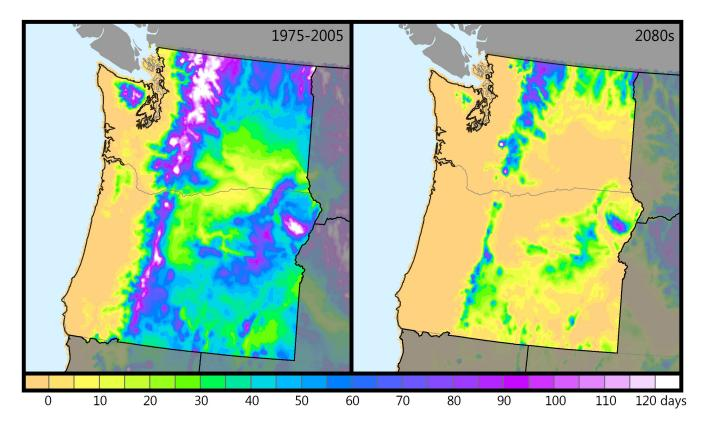


Figure 6 - Snow residence time will decrease in the future, particularly on the east side of the Cascade Range. Modeled change in snow residence time for 1975–2005 and the 2080s in days, using a high greenhouse gas emission scenario (RCP8.5; no climate policy and high population). <u>Click here for more details and interactive maps</u>.

Management Response Options—Water Availability

- » Manage for healthy drought-resilient forest ecosystems by favoring drought-tolerant tree species and genotypes, and maintaining more open forest structures in drier forests.
- » Redesign roads to reduce the velocity of downstream drainage.
- » Improve soil properties and soil water infiltration and retention by producing biochar onsite where feasible (Pacific Northwest Biochar Atlas, n.d.).
- » Restore wet meadows and riparian areas through activities such as placing logs into streams, reintroducing American beavers, and constructing structures mimicking beaver dams, to reduce streamflow velocity (Erwin 2009, Mitch et al. 2013).
- » Retain water on the landscape with activities that promote healthy soils. Increase water conservation with better technology and less wasteful practices, including stream restoration, making water systems more resilient to drought (e.g., deeper wells), and preparing for future storage needs.
- » Construct low-rise dams in arid landscapes where streams are already eroded, especially on non-fishbearing streams.
- » Quantify water budgets in order to manage watersheds more effectively.
- » Increase water conservation within U.S. Forest Service operations and modernize infrastructure (e.g., roads, trails, and facilities).



Forests and Disturbances

Forest growth is likely to decrease in most areas in the Pacific Northwest because of drought-related water limitations, especially in low to mid elevation coniferous forests. Douglas fir, an important ecological and economic species, is expected to have lower growth on both the east and west sides of the Cascade Range (Littell 2006, Restaino et al. 2016). High elevation coniferous forests are likely to increase in growth because less snowpack will create a longer growing season (Mote et al. 2005, Littell et al. 2010).

More tree mortality can be expected, especially in dense stands, at the lower treeline, and in whitebark pine that are already stressed from white pine blister rust (Bega 1978, Sturrock et al. 2011). Trees of many species and sizes can be affected simultaneously.

Rising temperatures may extend the length of the growing season, creating a greater demand for water by vegetation (Littell et al. 2010). Dry soils and topographic positions that do not retain soil moisture are vulnerable, especially where they affect seedling establishment (Joslin et al. 2000). Western hemlock, which have shallow roots, are sensitive to prolonged dry weather (Burns et al. 1990). Carbon storage may be reduced as vegetative growth decreases, forest disturbances increase, and early seral forest structure becomes more prevalent across the landscape (Kashian et al. 2006).

Drought frequency and duration affect the frequency and extent of wildfires and other disturbances. Drought increases fuel flammability by reducing fuel moisture and increasing the concentrations of volatile chemicals in leaves and needles (Simard 1968). In forests, highly combustible fine fuels will dry earlier in the growing season and remain dry longer (Westerling et al. 2006).

Dense forests are particularly susceptible to bark beetle attack, and although beetles typically focus on weak trees, they can also spread to nearby drought-stressed but otherwise vigorous trees (Cates and Alexander 1982, Fettig et al. 2007, Lieutier 2004).

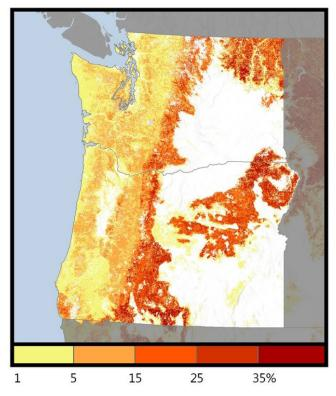


Figure 7 - Projected percent of basal area lost due to insects and diseases, including all damage agents, across all hosts, between 2013 and 2027. <u>Click here for more information and</u> <u>interactive maps about forest disturbances and drought</u>.

Management Response Options—Forests and Disturbances

- » Increase vigor of trees by reducing forest density with mechanical thinning and prescribed fire.
- » Favor drought-tolerant species in mixed conifer forests.
- » Monitor for drought using ground-, aerial-, and satellite-based systems.
- » Leverage existing early drought warning systems such as the <u>Evaporative Demand Drought Index</u> (EDDI) and develop additional early warning indicators for drought. Develop drought risk maps



as has been done for insects and disease (e.g., Kerns et al. 2016).

- » Increase use of managed wildfire where appropriate, reduce fuels and conserve on water on the land.
- » Identify and protect drought refugia where soil moisture is expected to remain high enough that vegetation and habitat will not change significantly.
- » Use natural landscape features and management techniques to slow snowmelt.
- » Use partnerships to increase capacity for mitigating and responding to drought (e.g., create a regional coordinating group of the National Drought Resilience Partnership).
- Consider the effects of drought in forest plan revisions and NEPA documents for projects where appropriate.

Rangelands

Drought reduces growth in rangelands during the growing season, especially if large numbers of non-native annual grasses are present (Fehmi and Kong 2012, Runyon et al. 2012), and can favor the spread of those grasses (Tisdale et al. 1965, Kindschy 1994, Tausch et al. 1994). Excessive reductions in aboveground plant material through grazing by livestock or wild horses and burros during drought reduces belowground roots, creating growing space for invasive plant species (Biondini et al. 1998, Fuhlendorf et al. 2001).

Although grazing typically occurs on perennial grasses, shrubs are also prone to browsing when grasses are unproductive or dormant. Livestock are more likely to graze riparian areas during the summer when conditions are hottest, and when grasses in the adjoining uplands are dormant.

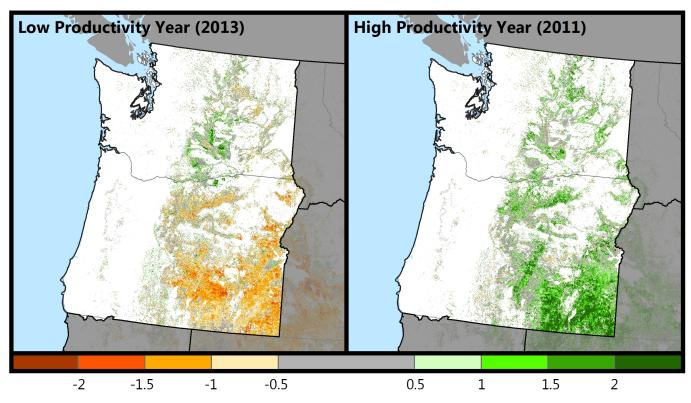


Figure 8 - Relative rangeland productivity in 2011 was above average for most of OR/WA as indicated by green colors (positive numbers) in the map. In 2013, much of southwest Oregon was below average as indicated by orange colors (negative numbers) which was likely caused by a combination of the preceding year's average soil moisture and current year's moisture deficit. (Data source: Reeves 2017). <u>Click here</u> for more information and interactive maps.



As drought intensity increases, rangeland productivity decreases, although the amount of decrease depends on the type of site (e.g., sagebrush-steppe versus mountain meadows). In semiarid sites, non-native annual grasses (e.g., cheatgrass) tend to increase fire frequency and fire spread (Balch et al. 2013).

Typically, large rangeland fires occur when a high-productivity year that produces abundant fine fuels is followed by a drought that reduces fuel moisture. In some cases, drought induces more intense fire behavior, increasing the difficulty of suppression. Although fuel quantity typically controls energy released during a fire, drought can extend the duration of conditions under which fuels will readily burn (Brown et al. 2005).



Figure 9 - Hash Rock Fire, Ochoco National Forest, 2016

Management Response Options—Rangelands

- » Reduce non-native species, especially cheatgrass and other annual species that increase fire frequency.
- » During drought and the post-drought recovery periods, consider altering grazing practices such as shortening the grazing season, reducing the number of grazing animals, or altering the timing of grazing activities to mitigate for reduced vegetation productivity. These actions may also improve soil health by increasing ground cover and soil organic matter, and reducing degradation of biological soil crust.

- » Increase round-ups of wild horses and burros.
- » Provide supplemental water away from riparian areas.
- » Work collaboratively with ranchers to develop grazing plans that promote drought resilience.

Water and Ecosystem Services

Water is the most widely valued resource provided by public lands. During times of drought, decisions about allocation of limited water often involve trade-offs among fish habitat, agricultural use, municipal use, recreational use, and livestock grazing.

Water quality may also be affected by drought. Warmer temperatures, in addition to limited water availability, may increase the likelihood of algal blooms that degrade aquatic habitat and can be harmful to people.



Figure 10 - Algal blooms in Haystack Reservoir (Crooked River National Grassland) are stimulated by extended periods of warm weather and limited water, resulting in undesirable conditions for recreation (Forest Service photo).



During non-drought years, forests generally have sufficiently high water quality. However, water bodies are impaired mostly during periods of high temperatures, exacerbated by drought, thus affecting aquatic species. There are nearly 1000 special-use permits in the Pacific Northwest Region for various water uses including ditches, pipelines, wells, reservoirs, and dams—all of which are assets that may be negatively affected by drought conditions.

Management Response Options—Water and Ecosystem Services

- » Assess and map risks to critical fish habitat, and infrastructure such as roads and recreational sites.
- » Assess and map areas serving as cold water refugia where water bodies will remain cool enough to support native aquatic biota.
- » Increase floodplain connectivity with vegetation restoration and instream improvements.
- » Remove infrastructure that was designed to drain water in order to promote stream channel complexity.
- » Protect critical fish habitat from livestock impacts using tactics such as fencing off riparian areas or providing alternative water supplies for livestock.
- » Communicate with stakeholders about resources and values at risk, such as the effects of non-native fish species on native fish populations. Collaborate with federal and state agencies to prioritize nonnative fish management activities.
- » Improve water efficiencies, particularly in irrigation.
- » Remove dikes and levees to restore connectivity of streams and floodplains where feasible.
- » Reduce road density to reduce sedimentation and improve water quality.



Figure 11 - Emergency drawdown for irrigation of Eightmile Lake in Alpine Lakes Wilderness, Okanogan-Wenatchee National Forest, Sept. 2015 (Forest Service photo).

Next Steps

The information developed in the regional drought workshops will be used to develop a Forest Service General Technical Report that synthesizes the most important issues related to drought effects on natural resources and adaptation actions. Building on information generated from a previously-published drought science synthesis (Vose et al. 2016) and drought workshops, this publication will describe planning and management options in each Forest Service region, providing the necessary documentation for on-the-ground actions.

The Forest Service and Bureau of Land Management in Oregon and Washington are working with partners to coordinate management responses to drought, extreme weather, and other disturbances to forest and rangeland ecosystems. This will be an ongoing effort to ensure long term sustainability of natural resources and ecosystem services on public lands.



References

Anderson, B., Anderson, C., Christensen, D. [et al.]. 2016. 2015 drought response: summary report. Olympia, WA, Washington State Department of Ecology. 11-16-001.

Balch, J.K., Bradley, B.A., D'Antonio, C.M. [et al.]. 2013. Introduced annual grass increases regional fire activity across the arid western USA (1980-2009). Global Change Biology. 19: 173-183.

Bega, R.V. 1978. White pine blister rust. Agriculture Handbook 521. In: Bega R.V., ed. Diseases of Pacific Coast Conifers. Washington, DC: U.S. Department of Agriculture, Forest Service: 94-98.

Biondini, M.E., Patton, B.D., Nyren, P.E. 1998. <u>Grazing intensity and ecosystem processes in a northern mixed-grass prairie.</u> Ecological Applications. 8: 469-579.

Brown, K.J., Clark, J.S., Grimm, E.C. [et al.]. 2005. Fire cycles in North American interior grasslands and their relation to prairie drought. Proceedings of the National Academy of Sciences of the United States of America.102: 8865-8870.

Burns, R.M., Honkala, B.H., tech coords. 1990. Silvics of North America: Volume 1. Conifers. Agriculture Handbook 654. Washington, DC: U.S. Department of Agriculture Forest Service: 675 p.

Cates, R., Alexander, H. 1982. Host resistance and susceptibility. In: Mitton, J., Sturgeon, K. eds. Bark beetles of North American conifers: a system for study of evolutionary biology. Austin, TX: University of Texas Press: 212-260.

Crausbay, S., Ramirez, A., Carter, S. [et al.]. 2017. Defining ecological drought for the 21st Century. Bulletin of the American Meteorological Society. <u>Preliminary online version</u>.

Drost, B.W., Whiteman, K.J., Gonthier, J.B. 1990. <u>Geologic framework of the Columbia Plateau aquifer system,</u> <u>Washington, Oregon, and Idaho</u>. U.S. Geological Survey Water-Resources Investigations Report, 87-4238. Portland, OR: U.S. Department of Interior, Geological Survey.

Elsner, M.M., Cuo, L., Voisin, N. [et al.]. 2010. Implications of 21st century climate change for the hydrology of Washington State. Climatic Change. 102: 225-260.

Fehmi, J.S., Kong, T.M. 2012. Effects of soil type, rainfall, straw mulch, and fertilizer on semi-arid vegetation establishment, growth and diversity. Ecological Engineering. 44: 70-77.

Fettig, C.J., Klepzig, K.D., Billings, R.F. [et al.]. 2007. <u>The effectiveness of vegetation management practices for prevention</u> and control of bark beetle infestations in coniferous forests of the Western and Southern United States. Forest Ecology and Management 238: 24-53.

Finch, D.M., Pendleton, R.L., Reeves, M.C. [et al.]. 2016. Rangeland drought: Effects, restoration, and adaptation [Chap. 8]. In: Vose, J.M., Clark, J.S., Luce, C.H., Patel-Weynard, T., eds. <u>Effects of drought on forests and rangelands in the United</u> <u>States: A comprehensive science synthesis</u>. Gen. Tech. Rep. WO-93b. Washington, DC: U.S. Department of Agriculture, Forest Service, Washington Office: 155-194.

Fuhlendorf, S.D., Briske, D.D., Smeins, F.E. 2001. <u>Herbaceous vegetation change in variable rangeland environments: The relative contribution of grazing and climatic variability</u>. Applied Vegetation Science. 4: 177-188.



Hamlet, A.F., Elsner, M.M., Mauger, G.S. [et al.]. 2013. <u>An overview of the Columbia Basin climate change scenarios project:</u> <u>Approach, methods, and summary of key results</u>. Atmosphere-Ocean. 51(4): 392-415.

Harpold, A.A., Dettinger, M., Rajagopal, S. 2017. Defining snow drought and why it matters. Eos, 98. Retrieved from <u>https://eos.org/opinions/defining-snow-drought-and-why-it-matters</u>

Joslin, J.D., Wolfe, M.H., Hanson, P.J. 2000. Effects of altered water regimes on forest root systems. New Phytologist. 147: 117-129.

Kashian, D.M., Romme, W.H., Tinker, D.B. [et al.]. 2006. <u>Carbon storage on landscapes with stand-replacing fires</u>. BioScience. 56(7): 598-606.

Kerns, B.K., Kim, J.B., Kline, J.D., [et al.]. 2016. US exposure to multiple landscape stressors and climate change. Regional Environmental Change. 16: 2129-2140.

Kindschy, R. R. 1994. Pristine vegetation of the Jordan Crater kipukas: 1978-91. In: S. B. Monsen, S. G. Kitchen, eds. <u>Proceedings-Ecology and management of annual rangelands</u>. Gen. Tech. Rep. INT-GTR-313. Ogden, UT: U.S. Department of Agriculture, Forest Service, Intermountain Research Station: 85-88.

Konrad, C.P. 2006. Location and timing of river-aquifer exchanges in six tributaries to the Columbia River in the Pacific Northwest of the United States. Journal of Hydrology. 329: 444-470.

Kormos, P.R., Luce, C.H., Wenger, S.J. [et al.]. 2016. <u>Trends and sensitivities of low streamflow extremes to discharge</u> timing and magnitude in Pacific Northwest mountain streams. Water Resources Research. 52: 4990–5007.

Lieutier, F. 2004. Mechanisms of resistance in conifers and bark beetle attack. In: Wagner M.R.; Clancy, K.M.; Lieutier, F; Paine, T.D., eds. <u>Mechanisms and deployment of resistance in trees in insects</u>. Boston: Kluwer Academic: 31-78.

Littell, J.S. 2006. Climate impacts to forest ecosystem processes: Douglas-fir growth in north-western U.S. mountain landscapes and area burned by wildfire in western U.S. eco-provinces. Seattle, WA: University of Washington. 171 p. Ph.D. dissertation.

Littell, J.S., Oneil, E.E., McKenzie, D. [et al.]. 2010. Forest ecosystems, disturbance, and climatic change in Washington State, USA. Climatic Change. 102: 129-158.

Mote, P.W., Hamlet, A.F., Clark, M.P. [et al.]. 2005. <u>Declining mountain snowpack in western North America</u>. Bulletin of the American Meteorological Society. 86: 39-49. Pacific Northwest Biochar Atlas. Retrieved from http://www.pnwbiochar.org/. (Accessed September 26, 2017).

Restaino, C.M., Peterson, D.L., Littell, J. 2016. <u>Increased water deficit decreases Douglas fir growth throughout western US</u> <u>forests</u>. Proceedings of the National Academy of Sciences of the United States of America. 113: 9557-9562.

Runyon, J.B., Butler, J.L., Friggens, M.M. 2012. Invasive species and climate change (Chapter 7). In: Finch, D.M., ed. <u>Climate change in grasslands, shrublands, and deserts of the interior American West: a review and needs assessment.</u> Gen. Tech. Rep. RMRS-GTR-285. Fort Collins, CO: U.S. Department of Agriculture, Forest Service, Rocky Mountain Research Station: 97-115.

Simard, A.J. 1968. <u>The moisture content of forest fuels: a review of the basic concepts</u>. Information Report FF-X-14. Ottawa, Ontario: Forest Fire Research Institute. 47 p.



Snover, A.K., Mauger, G.S., Whitely Binder, L.C. [et al.]. 2013. <u>Climate change impacts and adaptation in Washington</u> <u>State: Technical summaries for decision makers</u>. State of Knowledge Report prepared for the Washington State Department of Ecology. Climate Impacts Group, University of Washington, Seattle.

Stewart, I., Cayan, D., Dettinger, M. 2005. Changes toward earlier streamflow timing across western North America. Journal of Climate. 18(8): 1136–1155. DOI:10.1175/JCLI3321.1.

Sturrock, R.N., Frankel, S.J., Brown, A.V. [et al.]. 2011. Climate change and forest diseases. Plant Pathology. 60: 133-149.

Tague, C., Grant, G.E. 2009. <u>Groundwater dynamics mediate low-flow response to global warming in snow-dominated alpine</u> regions. Water Resources Research. 45: 1-12.

Tausch, R.J., Svejcar, T., Burkhardt, J.W. 1994. Patterns of annual grass dominance on Anaho Island: implications for Great Basin vegetation management. In: Monsen, S.B., Kitchen, S.G., comps. <u>Symposium on ecology, management, and restoration of Intermountain annual rangelands</u>, 1992 May 18-21. Boise, ID. Gen. Tech. Rep. INT-GTR-313. Ogden, UT: U.S. Department of Agriculture, Forest Service, Intermountain Research Station: 120-125.

Tisdale, E. W., Hironaka, M., Fosberg, M.A. 1965. An area of pristine vegetation in Craters of the Moon National Monument. Idaho. Ecology 46: 349-352.

Van Loon, A.F., Gleeson, T., Clark, J. [et al.]. 2016. Drought in the anthropocene. Nature Geoscience. 9(2): 89-91.

Vose, J.M., Miniat, C.F., Luce, C.H. 2016. Ecohydrological implications of drought. In: Vose, J.M., Clark, J.S., Luce, C.H., Patel-Weynard, T., eds. Effects of drought on forests and rangelands in the United States: A comprehensive science synthesis. Gen. Tech. Rep. WO-93b. Washington, DC: U.S. Department of Agriculture, Forest Service, Washington Office: 231-251.

Wilhite, D.A., Glantz, M.H. 1985. <u>Understanding the drought phenomenon: The role of definitions</u>. Water International. 10(3): 111–120.

This fact sheet was written by Joanne Ho and Becky Gravenmeier. Any errors or omissions remain the responsibility of the authors.

