Forest Visit Documentation Form

Siuslaw National Forest

Forest Visit ID Name					
Forest Visit 7 . FS Road 2234, north off of Hwy 22.					
(Use any name you wish. Followed Forest Service road No.)					
Multiple stops on the same road, ID Name followed by 1, 2, 3, etc.)					
GPS DM or DMs location: Latitude					
45.06009_N					
Longitude					
123.45035_W					
(I-Phone compass provides Lat Long location or use the recommended App.)					
Latitude typically starts with 44^{0} and ends with a \mathbf{N} for north.					
Longitude typically starts with 123° and ends with \mathbf{W} for west.					
Compass Direction from Road (Check One)					
N NE E _X_ SE S SW W NW					

Road Number from Siuslaw Road Map: 2234

Measured Tree Circumference (inches): 195" –Douglas Fir = Diameter:

62

(Circumference / 3.141 = diameter)

Estimated diameter of Typical Dominant (tallest) Trees (inches): 60

Place an X next to tree species present. Doug fir: X Hemlock: X Cedar: X

Sitka Spruce: Alder: x Big Leaf Maple: X

Cedar:

Is a shade tolerant understory of Hemlock or Cedar present? Yes: X No: Describe understory: Thick with tall mature understory plants and lots of variation of tree height, largest canopy trees mostly Douglas Fir, also, Hemlock, vast sea of vine maple and huckleberry and other tall understory plants.

Plants Identified

Huckleberry: X Salmonberry: X Thimbleberry: X

Elderberry: Vine Maple: X Dogwood: Cascara: X

Salal: X Ferns: X Moss: X Lichen: X Fungi: X

Notes on other plants present: wood violets, native blackberry, deer fern

Animals observed:

Birds Present: pacific wren, chickadee, hawk, kinglet.

Notes: This stand is on both sides of the road. Large Mature Forest Stand. There was a lot of trash at the beginning of the road just off the hwy. There was a large 'nest' high in a fir tree, of some type of animal. (?)

Keeping Track of Your Forest Photos

Option 1: Before you take your forest photos, write down the forest visit name on the form and take a photo of the name. Then take the forest photos. Note that the photos **after** the forest visit name belong to that name.


Option 2: Take a screen shot while your GPS app is on before your forest and tree photos (I-Phone).


Optional (All information in the form will be viewable by the public)


Your Name:Madeline Strawberry & Mischa Brown


City: Woodburn and Salem State: Oregon


Insert Stand Photo (**Optional**)








































Insert Photo of the typical tree that was measured (**Optional**) ID/Name:



Save the document as a pdf file for uploading to the Forest Service comment portal.