Forest Visit Documentation Form

Siuslaw National Forest

Fores	st Visit ID	Name		SNF H	lebo Ran	ger Di	strict	,FS	road 12.
		Sto	op 3						
(Use a	any name y	ou wish	. Followed	l Forest	Service ro	ad No.)		
Multip	ole stops o	n the sar	me road, l	D Name	followed	by 1, 2	, 3, etc	c.)	
GPS	DM or DI	Ms loca	ntion: l	_atitud	e				
	45.04	1236N_							
					Longi	tude			
		12	23.49207	7W					
(I–Pho	one compa	ss provid	des Lat Lo	ong loca	ation or use	e the re	ecomn	nended	App.)
Latitu	de typicall	y starts v	with 44º a	nd ends	with a N	for nor	th.		
Longit	tude typica	ally starts	s with 123	and er	nds with W	for we	est.		
Comp	pass Dire	ection fr	rom Roa	d (Che	ck One)				Service of the servic
N	NE	E	SE	S	_ SW _	W _	_X_	NW _	

Road Number from Siuslaw Road Map: 12

Measured Tree Circumference (inches): 439"-Sitka Spruce = Diameter:

139.76

(Circumference / 3.141 = diameter)

Estimated diameter of Typical Dominant (tallest) Trees (inches): 100+

Place an X next to tree species present. Doug fir: x Hemlock: x Cedar: X

Sitka Spruce: X Alder: x Big Leaf Maple:

Is a shade tolerant understory of Hemlock or Cedar present? Yes: X No: Describe understory: Old Growth Forest with varied layers, pristine streams, lots and lots of tree holes, and cavities for wildlife.

Plants Identified

Huckleberry: X Salmonberry: X Thimbleberry: X Blackberry:x

Elderberry: X Vine Maple: X Dogwood: Cascara: X

Salal: X Ferns: X Moss: X Lichen: X Fungi: X

Notes on other plants present:

Animals observed:

Birds Present: Chestnut backed chickadee, raven, more (didn't have bird recorder on this trip)

Notes:

This old growth stand runs for at least half a mile on both sides of the road, some very impressive trees, a Doug Fir Mother Tree– 308" diameter, an old growth Hemlock– 253". The stand is pristine, the water is crystal clear, the old trees are protecting lots of wildlife habitat areas, and I am positive with a better survey a diversity of species live here.

Keeping Track of Your Forest Photos

Option 1: Before you take your forest photos, write down the forest visit name on the form and take a photo of the name. Then take the forest photos. Note that the photos **after** the forest visit name belong to that name.


Option 2: Take a screen shot while your GPS app is on before your forest and tree photos (I-Phone).

Optional (All information in the form will be viewable by the public)


Your Name: Madeline Strawberry and Tony Strawberry

City: Woodburn State:OR

Insert Stand Photo (**Optional**)
ID/Name





































Insert Photo of the typical tree that was measured (**Optional**) ID/Name:





Save the document as a pdf file for uploading to the Forest Service comment portal.