# Forest Visit Documentation Form

## **Siuslaw National Forest**

Forest Visit <b>ID Name</b> Road 2281 just east of unmaintained rd 116,					
#3 Stop 1					
(Use any name you wish. Followed Forest Service road No.)					
Multiple stops on the same road, I	D Name followed	by 1, 2, 3, et	tc.)		
<b>GPS</b> DM or DMs <b>location</b> : L					
1234600		Longi	tude		
(I-Phone compass provides Lat Lo	ong location or us	se the recomi	mended App.)		
Latitude typically starts with 44° a	nd ends with a <b>N</b>	for north.			
Longitude typically starts with 123	and ends with <b>V</b>	<b>V</b> for west.			
Compass Direction from Road	d (Check One)		S S S S S S S S S S S S S S S S S S S		
N _X_ NE E SE _	S SW	′ W	NW		

Road Number from Siuslaw Road Map:2281

Measured Tree Circumference (inches): 192" = Diameter: 61.127

(Circumference /3.141 = diameter)

Estimated diameter of Typical Dominant (tallest) Trees (inches): 40-80

Place an X next to tree species present. Doug fir:X Hemlock: X Cedar:

Sitka Spruce: Alder: X Big Leaf Maple:

Grand Fir: X

Is a shade tolerant understory of Hemlock or Cedar present? Yes: X No: Describe understory: 20–40 ft tall understory shrubs, mature and diverse plantings, and herbaceous plants.

#### **Plants Identified**

Huckleberry: x Salmonberry: Thimbleberry: x Blackberry: x

Elderberry: Vine Maple: x Dogwood: Cascara: x

Salal: x Ferns: x Moss: x Lichen: x Fungi: x

Notes on other plants present: Oceanspray, Oregon Grape, Wild Roses

Animals observed: Deer Scat

Birds Present: Brown Creeper, Chestnut Backed Chickadee, Golden Crowned Kinglet.

## **Notes:**

Mature Trees predominantly Doug Fir and Hemlock, Underston	ry Trees Hemlock,
Grand Fir, Alder.	

\_\_\_\_\_

\_\_\_\_

### **Keeping Track of Your Forest Photos**

Option 1: Before you take your forest photos, write down the forest visit name on the form and take a photo of the name. Then take the forest photos. Note that the photos **after** the forest visit name belong to that name.


Option 2: Take a screen shot while your GPS app is on before your forest and tree photos (I-Phone).


Optional (All information in the form will be viewable by the public)


Your Name: Madeline S. and Mischa B.

City: Woodburn and Salem State: OR

Insert Stand Photo (**Optional**)











Insert Photo of the typical tree that was measured (**Optional**) ID/Name:











Save the document as a pdf file for uploading to the Forest Service comment portal.