
Ex. 7: Photos of 27 Road Fuel Breaks Project Area











Forest Adjacent to Units 18 and 181 (on east side of FSR 2730200).



Forest Adjacent to Units 18 and 181 (on east side of FSR 2730200).



Forest Adjacent to Units 18 and 181 (on east side of FSR 2730200).

Forest Adjacent to Units 18 and 181 (on east side of FSR 2730200).




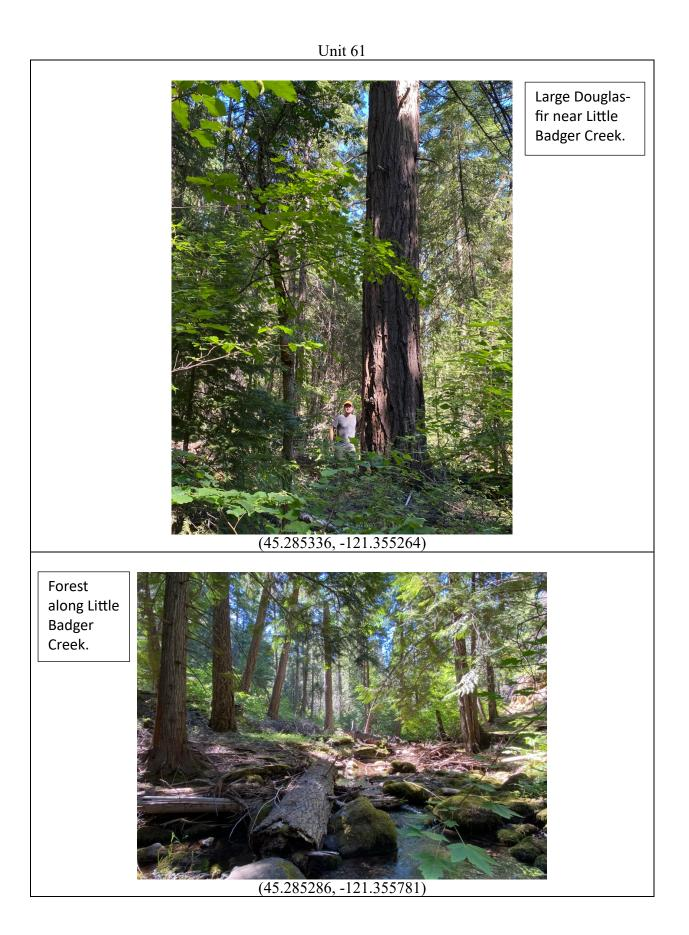
Large snags

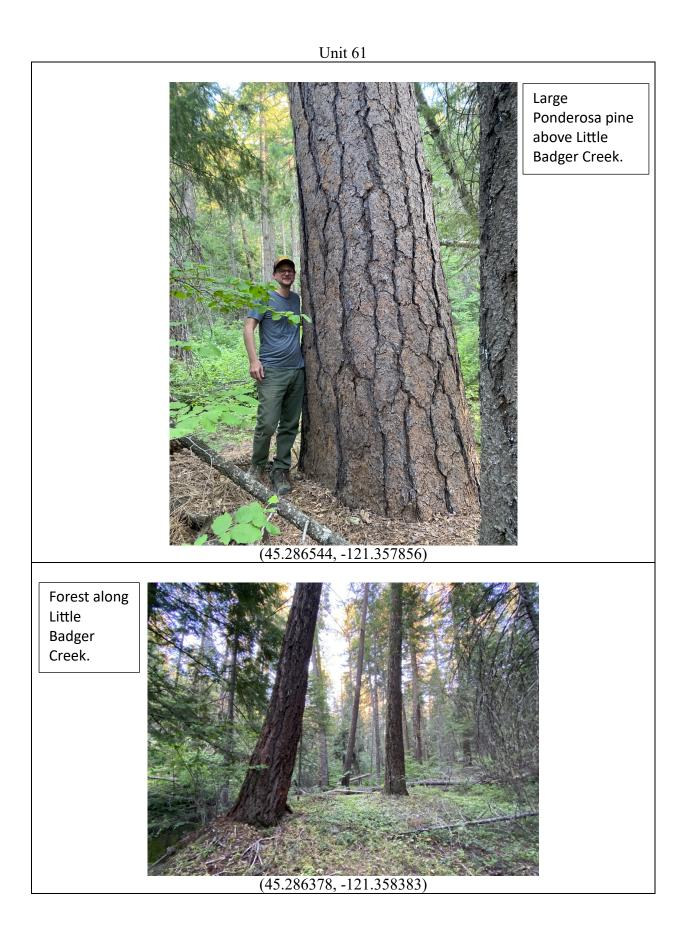
(45.343483, -121.453994)




(45.342261, -121.455239)







Units 53/54: Large ponderosa pines.







Unit 55: Large Douglas-fir near Tygh Creek.

(45.310608, -121.371322)



Unit 63: Large Douglas-fir in riparian area adjacent to Little Badger Creek and Badger Creek Wilderness.

(45.288425, -121.364106)



Forest adjacent to Unit 63 in Badger Creek Wilderness and Little Badger Creek riparian area.

(45.288806, -121.364028)



Forest adjacent to Unit 63 in Badger Creek Wilderness and Little Badger Creek riparian area.

(45.288881, -121.364036)



Forest adjacent to Unit 63 in Badger Creek Wilderness and Little Badger Creek riparian area.

(45.288742, -121.364028)

Unit 65: Large ponderosa pine.



(45.288403, -121.374397)